P.V.P SIDDHARTHA INSTITUTE OF TECHNOLOGY

DEPARTMENT OF FRESHMAN ENGINEERING

INDUCTION PROGRAM EVENTS

Phyto exhibition conducted for first year students on 22-10-2022









Career development program by Mr.Sai Devan, Soft skills trainer

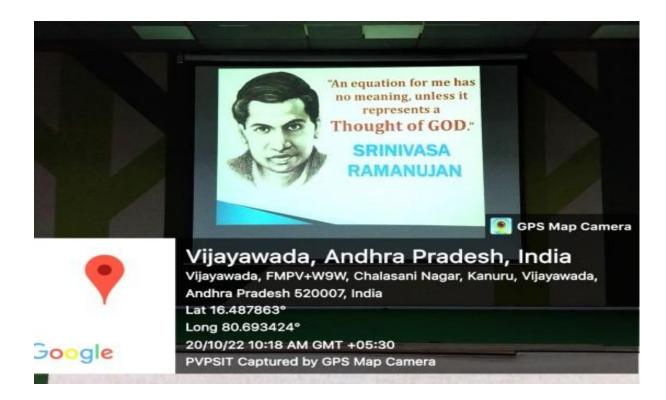


Work shop on "Applications of Engineering Mathematics" conducted on 20-10-2022

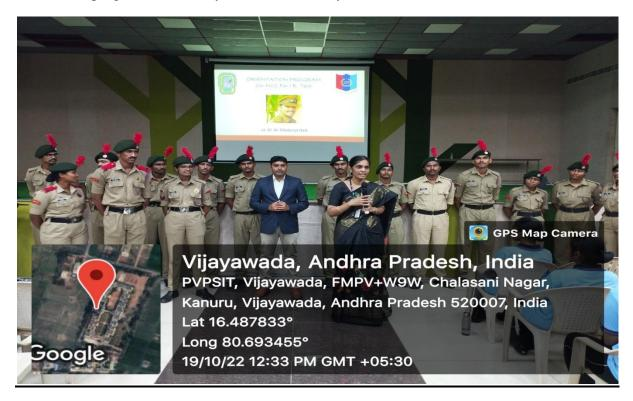








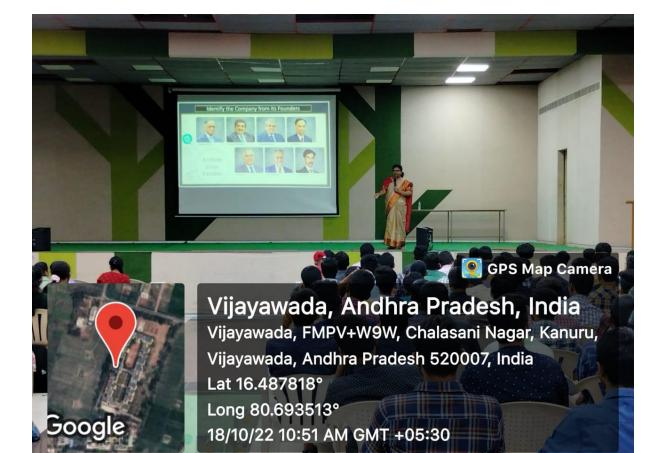
Orientation program on NCC by Lt.Dr.M. Dhadurya Naik on 19-10-2022





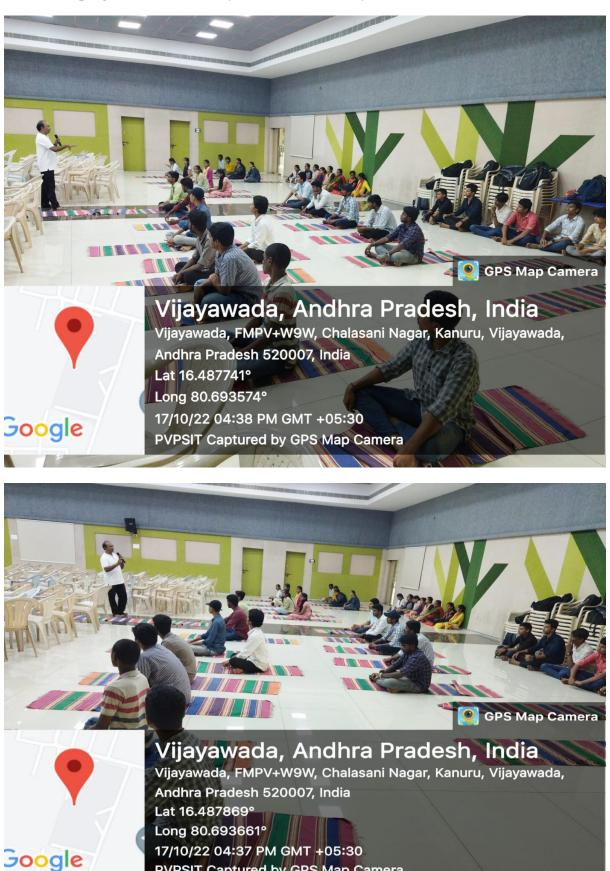
Program on "Role of Innovation in Enterpreneurship" by Mrs.M.KrishnaSowjanya, Enterpreneurship Trainer on 18-10-2022.







Orientation program on "YOGA" by Mr.K.V.S.K.Murthy on 17-10-2022



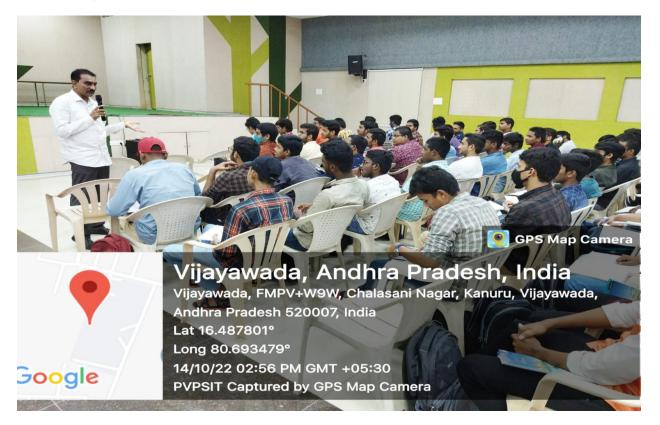
PVPSIT Captured by GPS Map Camera



Institute innovation council orientation by Dr.V.Jagadish on 15-10-2022.



Orientation program by Controller of examination Prof. Niranjankumar on 14-10-2022.











Campus visit conducted by NSS students for first year students







Life sciences orientation on 13/10/2022 by faculty of Environmental sciences

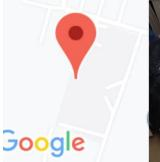




Mathematics seminar "Basic curves, surfaces and solids its applications" on 13/10/2022 by Dr. R. Chudamani faculty in Mathematics



GPS Map Camera



Vijayawada, Andhra Pradesh, India Vijayawada, FMPV+W9W, Chalasani Nagar, Kanuru, Vijayawada, Andhra Pradesh 520007, India Lat 16.487867° Long 80.69348° 13/10/22 10:30 AM GMT +05:30 PVPSIT Captured by GPS Map Camera Personality development program "Joy of Engineering and Life Skills" by Prof.KVSG.Muralikrishna, Director Academic planning, JNTU Kakinada on 12/10/2022





Vijayawada, Andhra Pradesh, India Vijayawada, FMPV+W9W, Chalasani Nagar, Kanuru, Vijayawada, Andhra Pradesh 520007, India Lat 16.48778° Long 80.693424° 12/10/22 03:09 PM GMT +05:30 PVPSIT Captured by GPS Map Camera




<complex-block><text>

Latitude 16.48776096°

Local 05:11:12 PM GMT 11:41:12 AM Longitude 80.69352123°

Altitude 8.64 meters Wednesday, 12.10.2022 T&P orientation program by placement officer Mr.G.RameshBabuon11-10-2022.

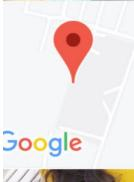




Guest lecture on "Universal Human values" by Dr. Surya Prasad of ECE on10-10-2022.



💡 GPS Map Camera



Vijayawada, Andhra Pradesh, India Vijayawada, FMPV+W9W, Chalasani Nagar, Kanuru, Vijayawada,

Andhra Pradesh 520007, India Lat 16,487908° Long 80.693427° 14/10/22 12:35 PM GMT +05:30 PVPSIT Captured by GPS Map Camera Women cell orientation program by Dr.R. Chudamani of Freshman Engineering department on 10/10/22.





Cultural club orientation by M. Rudramadevi, Coordinator, cultural club on 10/10/2022



