
#### <u>PVP SIDDHARTHA INSTITUTE OF TECHNOLOGY</u> <u>DEPARTMENT OF FRESHMAN NGINEERING</u> <u>EVENTS organized during A.Y:2022-23</u>

A one day seminar on "Skill Enhancement For Better Placement Opportunities" was organized to all the I B. Tech. students on 27.06.23.

Resource Person: Mr. G. Ramesh Babu, Training Placement Officer, PVPSIT





**/ijayawada, Andhra Pradesh, India** Prasad V Potluri Siddhartha Institute of Technology Chalasani Nagar, Kanuru, Vijayawada, Andhra Pradesh 520007, India at 16.483481° ong 80.693744°

27/06/23 11:51 AM GMT +05:30





#### 🔤 GPS Map Camera

Vijayawada, Andhra Pradesh, India Prasad V Potluri Siddhartha Institute of Technology Chalasani Nagar, Kanuru, Vijayawada, Andhra Pradesh 520007, India Lat 16.483481° Long 80.693744° 27/06/23 11:51 AM GMT +05:30 A One –Day Workshop on "Yoga Sakthi Chikitsa" was organized for I B. Tech. students on International Yoga Day - 21-06-2023.

Resource person: Dr Makala Satyanarayana, Founder, Indian OAM, Yoga Shakti Chikitsa.



As a part of Skill up gradation, Freshman Engineering Department, CSM Dept. & CSD Dept., in collaboration with Internal Quality Assurance Cell organized A Two- Day Workshop on 'Linked ListsUnleashed: Unlocking the Power of Data Structures' to I B. Tech. CSD & CSM students on 20-05-23 and 21-05-23. Resource Person: Mr. Sai Kiran, Technical Trainer, BYTS

VRSEC Mech Block Rd, Chalasani Nagar, Kanuru, Vijayawada, Andhra Pradesh 520007, India

Latitude 16.4869583333333334°

Local 01:40:00 PM GMT 08:10:00 AM Longitude 80.693225°

Altitude 16 meters Saturday, 20.05.2023 GPS Mc

Camera Lit

# GPS Mc Camera Lit

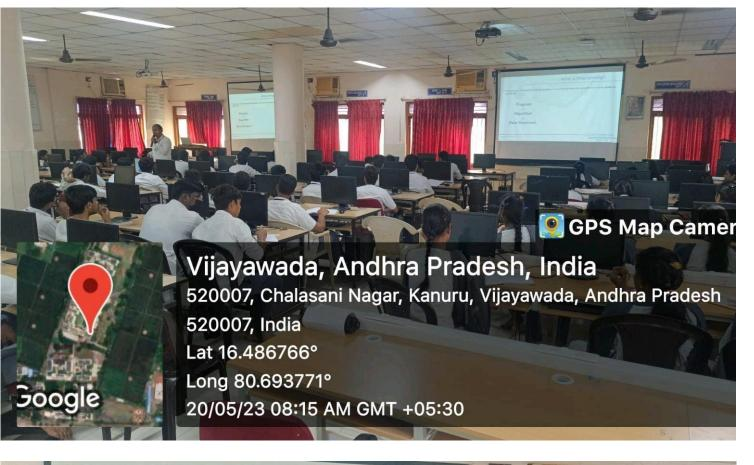
I B


VRSEC Mech Block Rd, Chalasani Nagar, Kanuru, Vijayawada, Andhra Pradesh 520007, India

Latitude 16.48696° Local 01:40:30 PM GMT 08:10:30 AM

Longitude 80.693315°


Altitude 16 meters Saturday, 20.05.2023 As a part of Skill upgradation, Freshman Engineering Department in collaboration with the IT department organized A One - Day Interdepartmental Workshop on 'A Road Map to Enhancing Competitive Programming Skills' to I B. Tech. IT students on 20-05-23. Resource Person: Dr. B. Tirupati Reddy, Professor of IT, PVPSIT





A Road Manuscriptic Competitive Programming Skills'



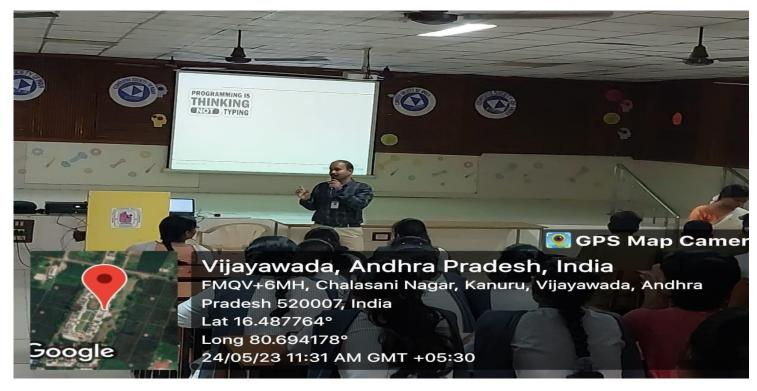


Vijayawada, Andhra Pradesh, India 520007, Chalasani Nagar, Kanuru, Vijayawada, Andhra Pradesh 520007, India Lat 16.486759° Long 80.693776° 20/05/23 12:17 PM GMT +05:30 A seminar on "Students as Toppers & Leaders" was organized for the I B.Tech students on 10.05.23. Resource Person: Ch. Srinivasa Rao, Mechanical Engineer, HAL Banglore.





Wings Talk Series-7: A seminar on 'Competitive Programming for High - End Placements' was organized for the I B. Tech. ECE students on 24.05.2023. Resource Person: Dr. B. Tirapati Rao, Professor of IT, PVPSIT.



College ISTE Student chapter conducted a JAM for I st year B. Tech. students on 20- 5-2023



Wings talk series-5 "Career Guidance:Scope of Mechanical Engineering after 2026" is organised on 18-04-2023

Resource person: Dr.P.Phani Prashanthi, Associate Professor, Department of Mechanical Engineering, PVPSIT.





A one-week work shop on "Student Innovation and Entreprenureship" conducted from 4-04-2023 to 11-04-2023

Resource person: Mrs.S.Krishana Sowjanya, Founder Businest consulting and training



### Vijayawada, Andhra Pradesh, India Vijayawada, FMPV+W9W, Chalasani Nagar, Kanuru, Vijayawada, Andhra Pradesh 520007, India Lat 16.487856° Long 80.693427° 04/04/23 10:00 AM GMT +05:30

🛯 GPS Map Camera





GI



Wings talk series-4 Innovation and Ideation: A Start-up talk by Alumni organized on 10-04-2023

thartha Institut

FRESHMAN ENGINEERING DEPAR


NINGS

## SPS Map Camera



Vijayawada, Andhra Pradesh, India Vijayawada, FMPV+W9W, Chalasani Nagar, Kanuru, Vijayawada, Andhra Pradesh 520007, India Lat 16.487768° Long 80.693426° 10/04/23 12:06 PM GMT +05:30

### GPS Map Camera



Vijayawada, Andhra Pradesh, India Vijayawada, FMPV+W9W, Chalasani Nagar, Kanuru, Vijayawada, Andhra Pradesh 520007, India Lat 16.48781° Long 80.69344° 10/04/23 12:07 PM GMT +05:30 A one day International seminar on "A source of innovative Entrepreneurship : Hemp -The Green Gold" organized for I B.Tech students on 21-03-2023.

Resource Person: Mr.Lenz Conrad Switchenberg, Senior Product Manager, Vodafone, Germany.



Long 80.693507° 21/03/23 03:14 PM GMT +05:30 PVPSIT Captured by GPS Map Camera

### SPS Map Camera



boogle

Vijayawada, Andhra Pradesh, India

Vijayawada, FMPV+W9W, Chalasani Nagar, Kanuru, Vijayawada, Andhra Pradesh 520007, India Lat 16.48782° Long 80.693494° 21/03/23 02:09 PM GMT +05:30

PVPSIT Captured by GPS Map Camera





Echo club, initiated by English Dept., conducted 'Creative speaking' competition on 25th March, 2023. Mr. M. Krishna coordinated the event



Vijayawada, FMQV+6MH, Chalasani Nagar, Kanuru, Vijayawada, Andhra Pradesh 520007, India

Latitude 16.4885163°

Local 05:31:37 PM GMT 12:01:37 PM Longitude 80.6944427°

Altitude 19 meters Saturday, 25.03.2023



520007, Chalasani Nagar, Kanuru, Vijayawada, Andhra Pradesh 520007, India

Latitude 16.488538333333334° Local 04:51:12 PM GMT 11:21:12 AM Longitude 80.694405°

Altitude 19 meters Saturday, 25.03.2023 13. The Department of FE organized four events on the occasion of SITAR Techfest23 held on 10th March and 11th March, 2023 for which Dr. A. Purnachandra Rao acted as Dept. Coordinator: The event Coordinators are as follows:.

- 1. Talking Titans (EXTEMPORE)- Dr. M. Prameela. Dr. V.S.N. Malleswari
- 2. Gaana (SINGING-Solo): Dr. Sk. Rehena Dr. T. Vidyullatha
- 3. Chitralekhana (PAINTING): Dr. R. Chudamani ,Mr. P. Ramakoteswara Rao
- 4. Srujana (CREATIVE WRITING English): Mrs. P. Lakshmi Lavanya Dr. N. Usha Rani



Vijayawada, FMQV+6MH, Chalasani Nagar, Kanuru, Vijayawada, Andhra Pradesh 520007, India

Latitude 16.4878733333333333 Longitude 80.694245°

Local 03:57:11 PM GMT 10:27:11 AM

Altitude 21 meters Friday, 10.03.2023





ooale

O GPS Map Camera **Vijayawada, Andhra Pradesh, India** PVP SIDDHARTHA INSTITUTE OF ITECHNOLOGY, Kanuru, Vijayawada, Andhra Pradesh 520007, India Lat 16.487264° Long 80.693984° 11/03/23 02:25 PM GMT +05:30

## GPS Map Camera



Vijayawada, Andhra Pradesh, India FMQV+6MH, Chalasani Nagar, Kanuru, Vijayawada, Andhra Pradesh 520007, India Lat 16.487755° Long 80.694094° 10/03/23 04:10 PM GMT +05:30 Industrial visits were organized for I B. Tech, students as a part of which they have visited CIPET: Centre for Skilling and Technical Support (CSTS), Surampally and Rautec Ceramics, China Avutapalli, from 27-03-2023 to 01-04-2023.

### 💽 GPS Map Camera

Krishna, Andhra Pradesh, India Surampalli Bus Stop, Nuzvid To Vijayawada Rd, Andhra Pradesh 521212, India Lat 16.602986° Long 80.717426° 28/03/23 11:55 AM GMT +05:30

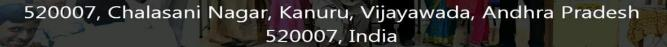
Google



A Guest Lecture was organised on personality Development by Faculty of English for I B. Tech. students on 31 - 3 - 23 and 1 - 4 - 23

Resource Person: Prof.Raja Vishwanathan, Associate Professor, NIT Warangal.





B

Latitude 16.48869166666<mark>6</mark>668°

Local 12:07:59 PM GMT 06:37:59 AM Longitude 80.69614333333334°

**GPS Map** 

Lite

Camera

Altitude 16 meters Saturday, 01.04.2023 A guest lecture on" Competitive Programing" by NDLI Club, FED was organized for I B. Tech. students on 29th March 2023. Resource Person: Prof. B. Jannaki Ramaiah, HOD, (CSD & AIML), PVPSIT Program coordinator: Mr. Ch. Murali Mohan.





A guest lecture on "Role of Multifunctional Materials in Technical Aspects" was conducted by Faculty of physics, Department of Freshman engineering for I B. Tech. students on 18th March 2023. Resource Person: Dr. Vattikondala Ganesh, Department of Physics and Nanotechnology, College of Engineering & Technology, SRM University, Kattankulathur





Faculty of English organized a one day faculty development program "Effective Teaching Learning Methodology for the Pluralistic Classroom" for the faculty on 25<sup>th</sup> February 2023. Prof.K.Venkata Reddy, EFLU is the resource person.
















Faculty of Chemistry organized a guest lecture "Relevance of artificial intelligence in chemistry research: current trends and future directions" for I B.Tech students on 11<sup>th</sup> January 2023.







On the Eve of International Day on Epidemic Preparedness, faculty of life Sciences have organized an "Awareness Programme on Environmental Sustainability" to all the I B. Tech. students on 24-12-22.

Resource Person: Dr. M. G. Deva Muni Reddy, Joint Director of Horticulture, A. P.











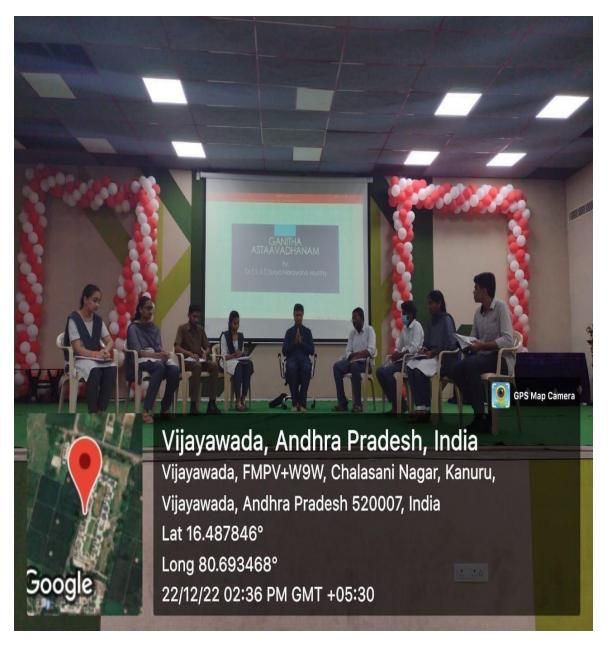







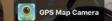


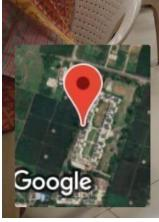
On the eve of "National Mathematics Day", Faculty of Mathematics, organized a One-day Workshop on "GANITA ASHTAVADHANAM" on 22-12-2022 to all I. B. Tech. Students. Resource Person: Dr. T. S.V. S. Suryanarayana Murthy, School Assistant in Maths, Z. P. P. High School, Amalapuram





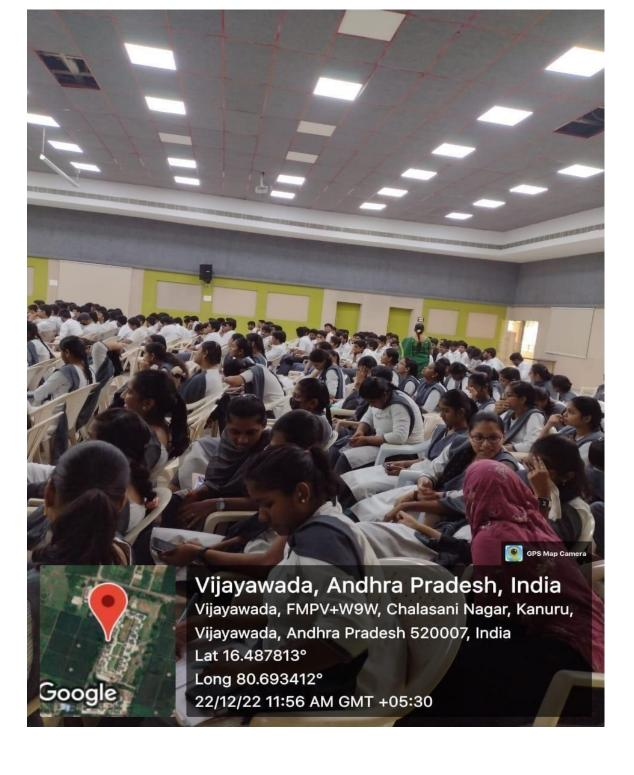






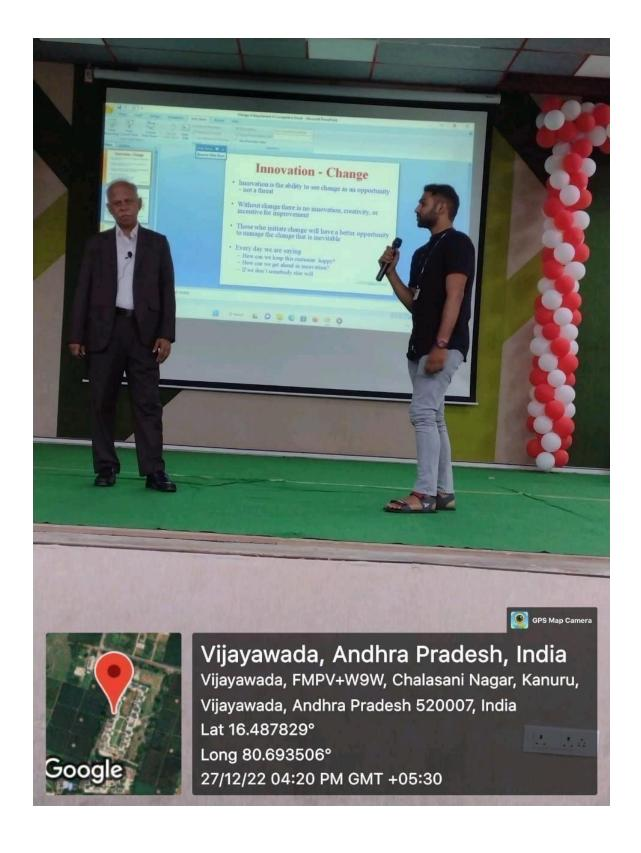
Vijayawada, Andhra Pradesh, India Vijayawada, FMPV+W9W, Chalasani Nagar, Kanuru, Vijayawada, Andhra Pradesh 520007, India Lat 16.48781° Long 80.693416° 22/12/22 10:32 AM GMT +05:30






The Faculty of Physics organized a guest lecture on "Change-A Requirement in the Competitive World" for all the I B. Tech. students on 27th December 2022. Resource Person: Prof. M. L. Sai Kumar, former Dean Public Enterprises Hyd.







On the eve of "National Mathematics Day", Faculty of Mathematics, conducted a General Quiz on 20-12-2022 for I B. Tech. Students.



A seminar on "power of concentration" was conducted for I B.Tech students on 05-12-2022 Resource person: Dr.Medasani Mohan, Director of Annamacharya Trust.



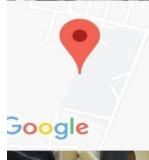
WINGS: Talk series -2 #SIH2022 (Smart India Hackathon) is organized by Freshman Engineering Department for the motivation of all the I B. Tech students towards Goal Setting on 14th Nov. 2022.





Google

Lat 16.487838° Long 80.693426° 14/11/22 04:27 PM GMT +05:30 **PVPSIT Captured by GPS Map Camera** 

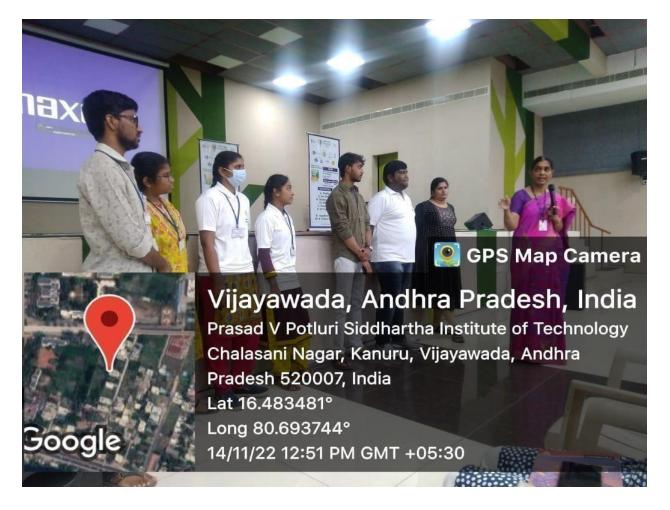


Vijayawada, Andhra Pradesh, India Vijayawada, FMPV+W9W, Chalasani Nagar, Kanuru, Vijayawada, Andhra Pradesh 520007, India Lat 16.487777° Long 80.693426° 14/11/22 03:15 PM GMT +05:30 PVPSIT Captured by GPS Map Camera

36


GPS Map Camera



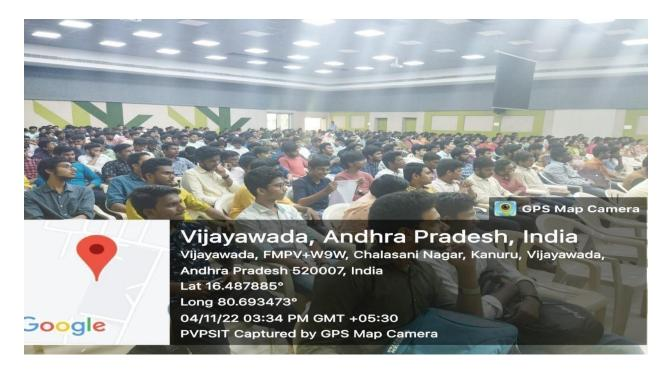


WINGS: Talk Series-1 Hands on Projects was organized by the Freshman Engineering Department for the motivation and clear thinking towards opportunities, to all the I B. Tech students on 4th Nov. 2022









A guest lecture was conducted for I B. Tech Mech. students on 'Career Prospects in Mechanical Engineering' on 21-11-2022 in collaboration with Internal Quality Assurance Cell, Dr. V. Anil Kumar, Scientist-G, Deputy General Manager, Vikram Sarabhai Space centre.





💽 GPS Map Camera



Google

A guest lecture was conducted for I B. Tech. EEE students on 'Career Prospects in Electrical & Electronics Engineering' on 28-11-2022. Md. Abdul Azeez, Assistant Executive Engineer, Dr. NTTPS, AP GENCO acted as Resource person.





Latitude

Longitude



Latitude

Longitude

A one day interdepartmental Faculty development program on "Outcome based education" organized by department of Freshman Engineering on 29-09-2022. Resource person:Dr.B.Janaki Ramaiah, Professor and Head,CSM & CSD, PVPSIT.

